Boundary Maps of <u>Existing</u> Community Redevelopment Areas (CRAs)

Morgan B. Gilreath, Jr. Volusia County Property Appraiser August 7, 2013

Daytona Beach – Ballough Road

Base Year – 1985

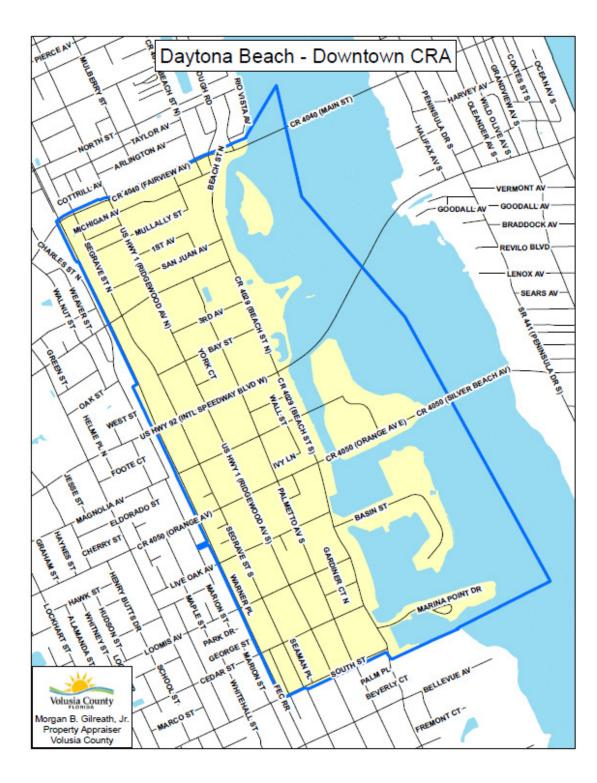
Base Taxable Value – 9,086,882



Daytona Beach - Downtown

Base Year - 1982

Base Taxable Value – 49,000,577



Daytona Beach – Main Street

Base Year – 1982

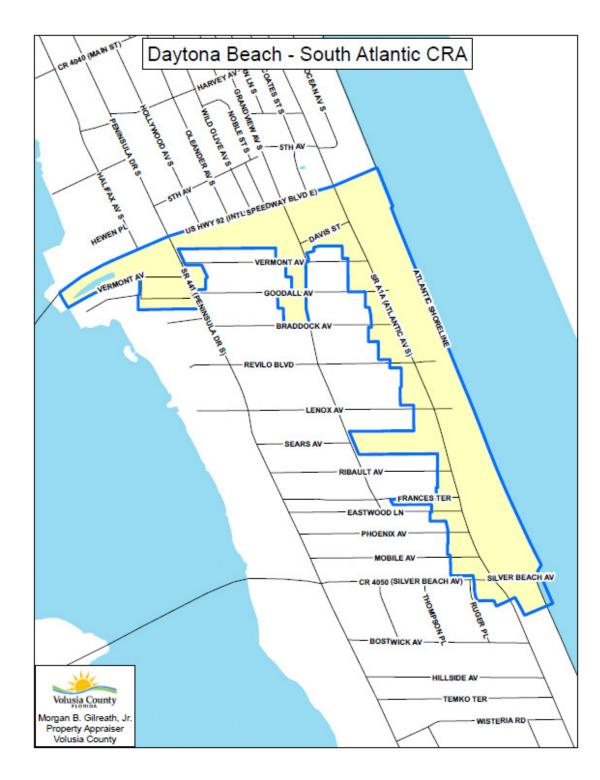
Base Taxable Value – 68,695,639



<u>Daytona Beach – South Atlantic</u>

Base Year – 2000

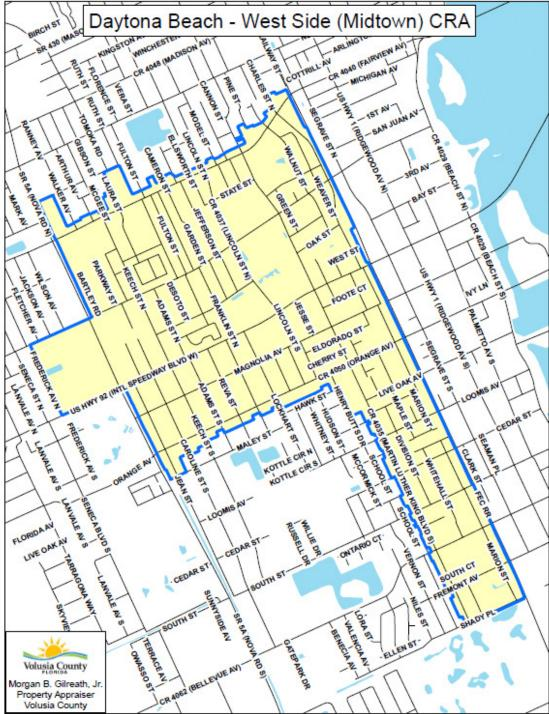
Base Taxable Value – 63,521,382



<u>Daytona Beach – West Side (Midtown)</u>

Base Year – 1997

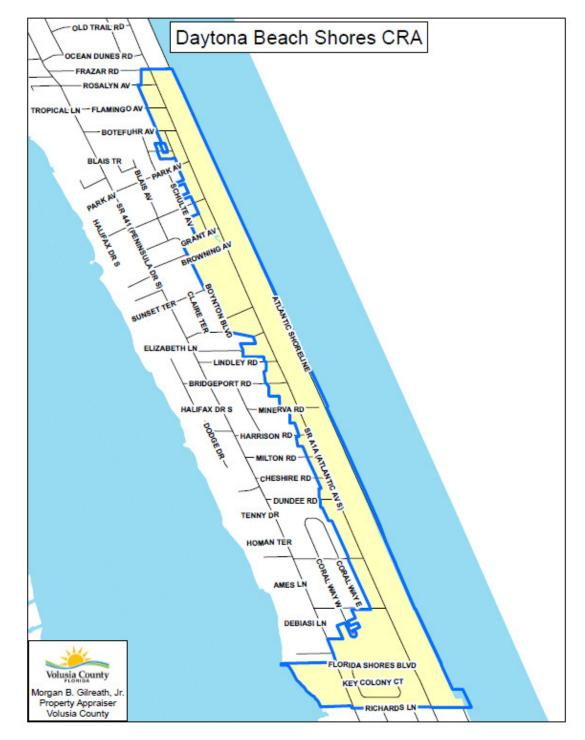
Base Taxable Value – 60,641,706



Daytona Beach Shores

Base Year – 2005

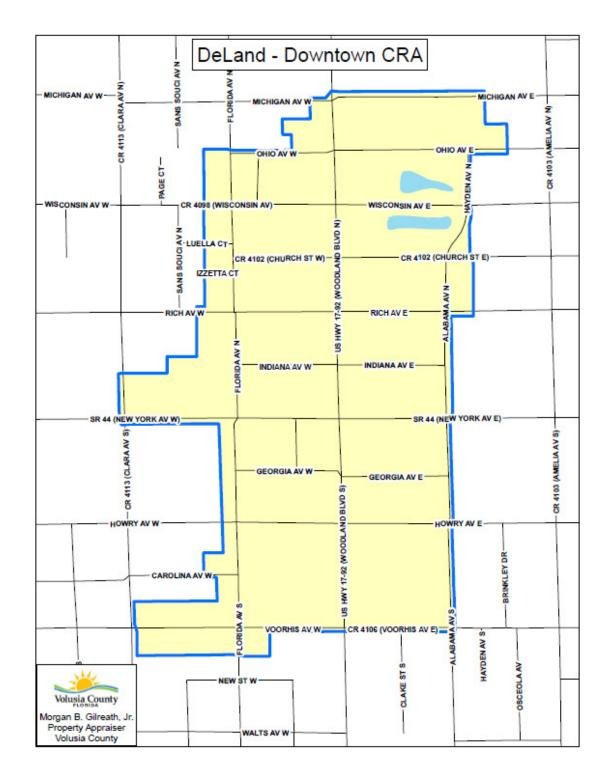
Base Taxable Value – 458,775,063



Deland - Downtown

Base Year – 1984

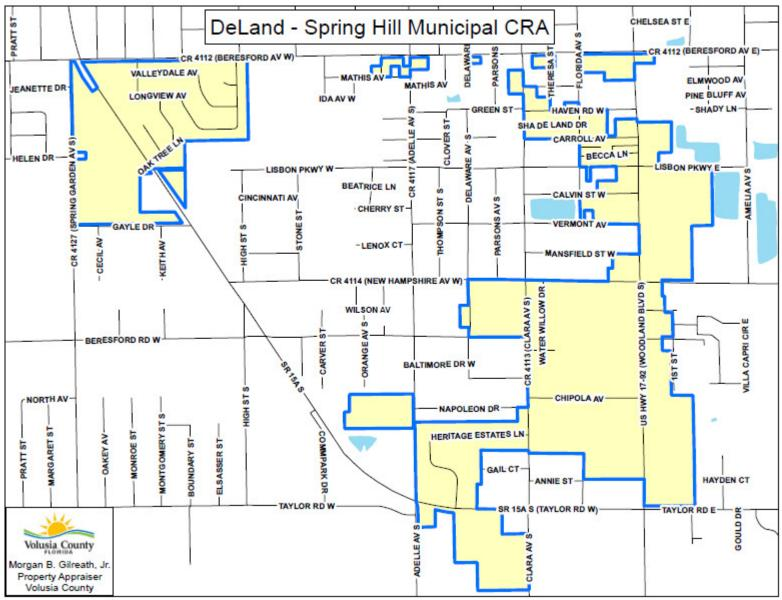
Base Taxable Value – 20,034,463



Deland – Spring Hill - Incorporated

Base Year – 2004

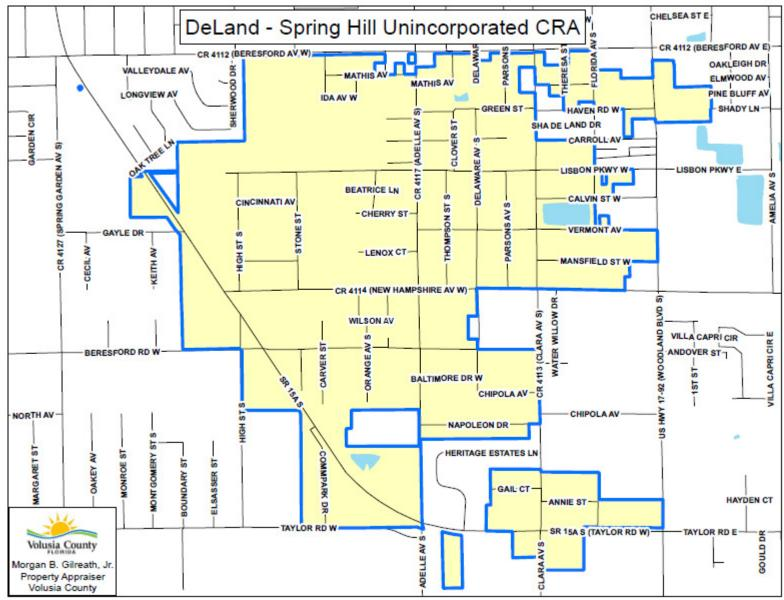
Base Taxable Value – 50,472,881



Deland – Spring Hill - Unincorporated

Base Year – 2004

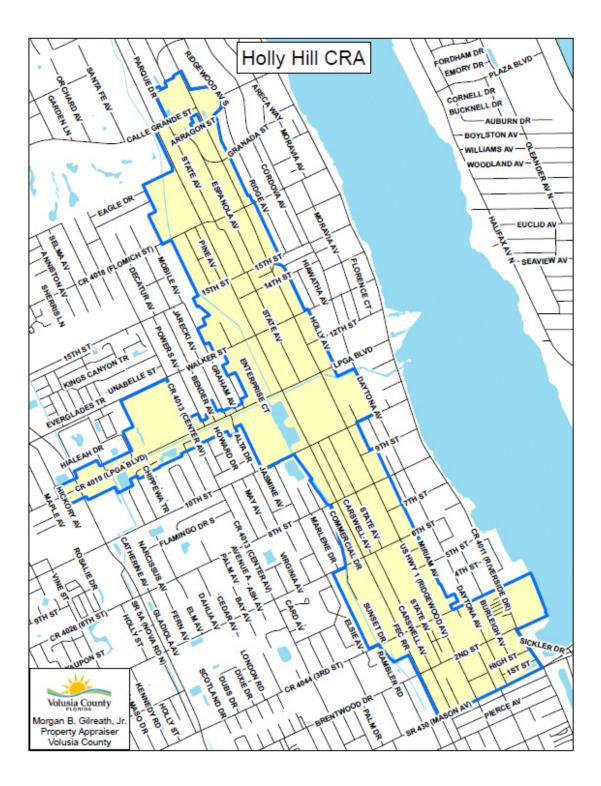
Base Taxable Value – 21,054,166



<u>Holly Hill</u>

Base Year – 1995

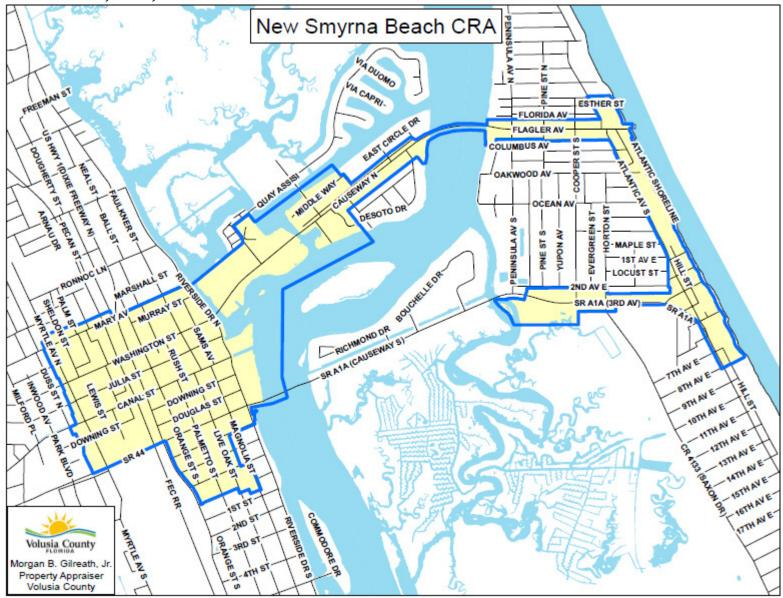
Base Taxable Value – 88,342,219



New Smyrna Beach

Base Year – 1985

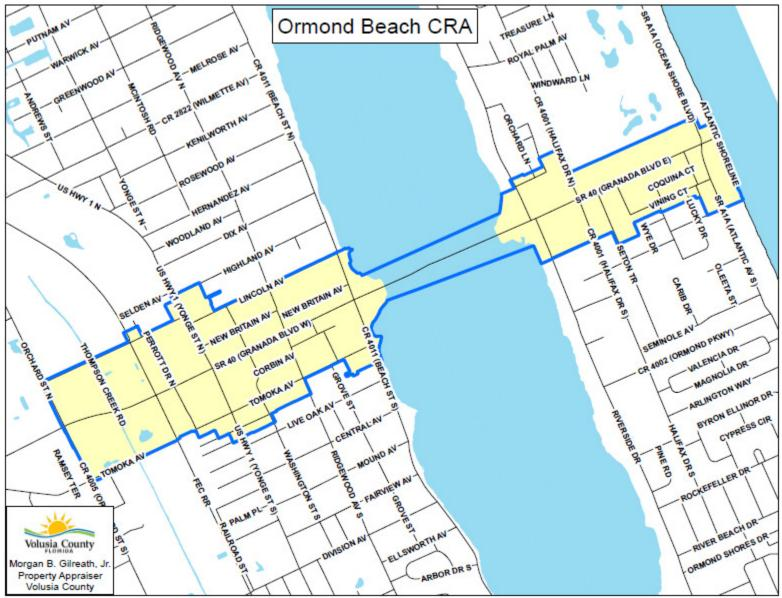
Base Taxable Value – 69,814,730



Ormond Beach

Base Year – 1984

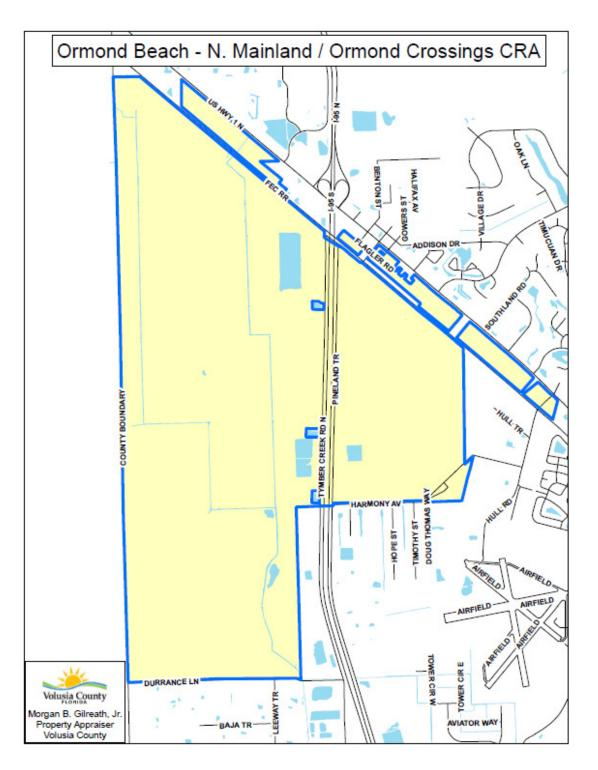
Base Taxable Value – 45,486,221



<u>Ormond Beach – North Mainland /</u> <u>Ormond Crossings</u>

Base Year – 2006

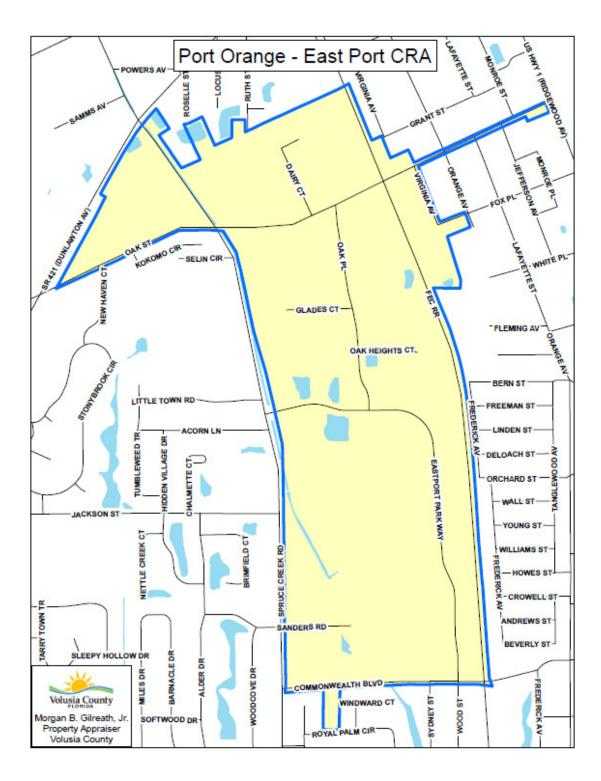
Base Taxable Value – 10,124,427



Port Orange – East Port

Base Year – 1995

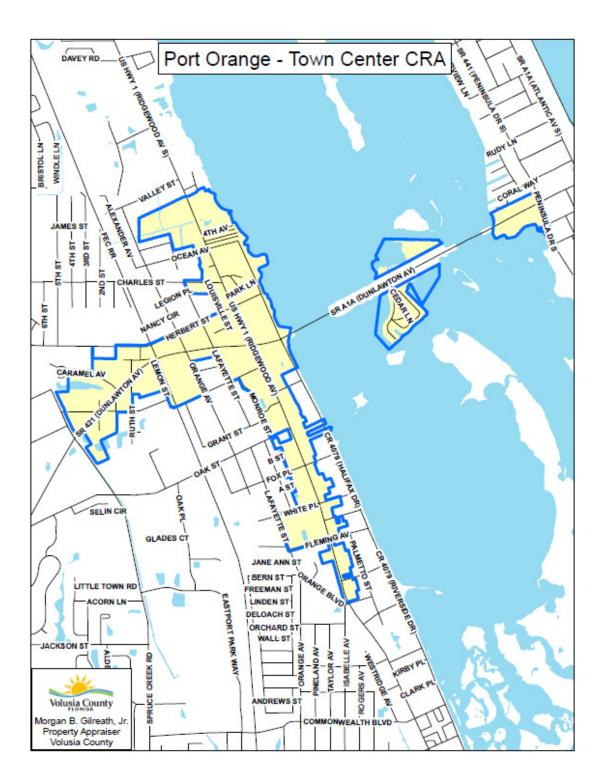
Base Taxable Value – 13,693,302



Port Orange – Town Center

Base Year – 1998

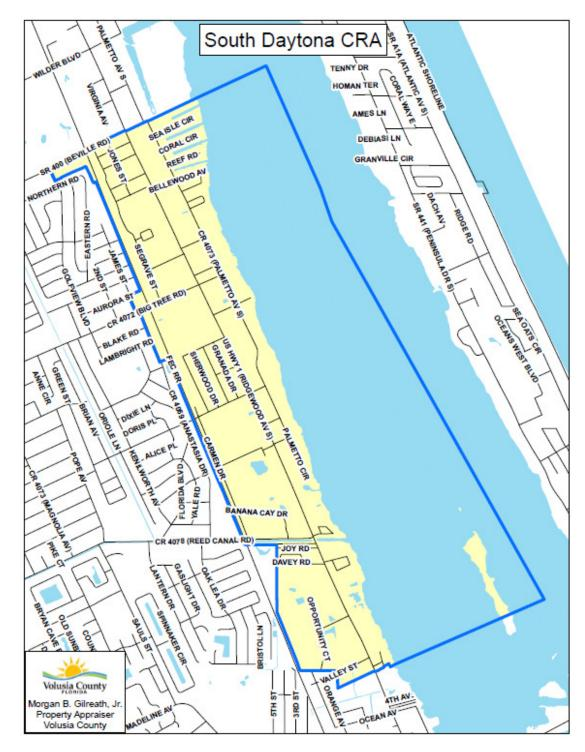
Base Taxable Value – 29,558,416



South Daytona

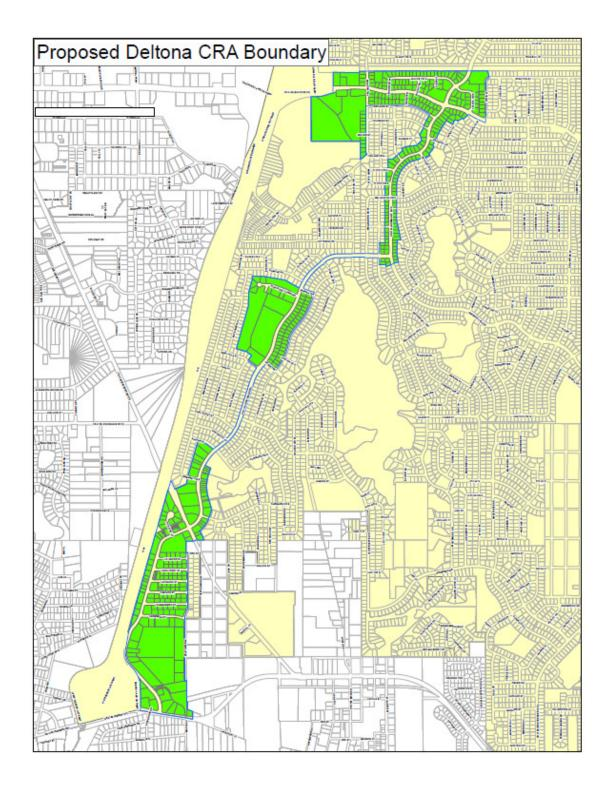
Base Year – 1997

Base Taxable Value – 116,601,454



Boundary Maps of <u>Proposed</u> Community Redevelopment Areas (CRAs)



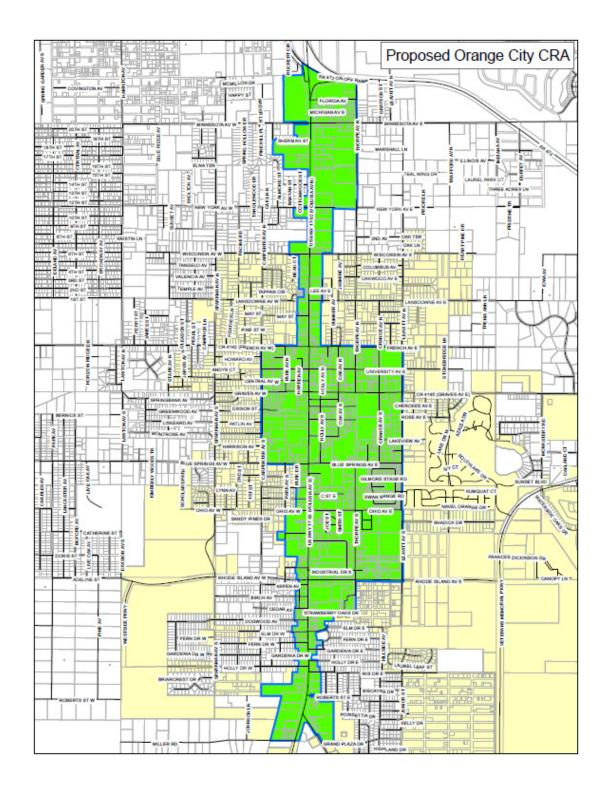


Proposed Edgewater CRA



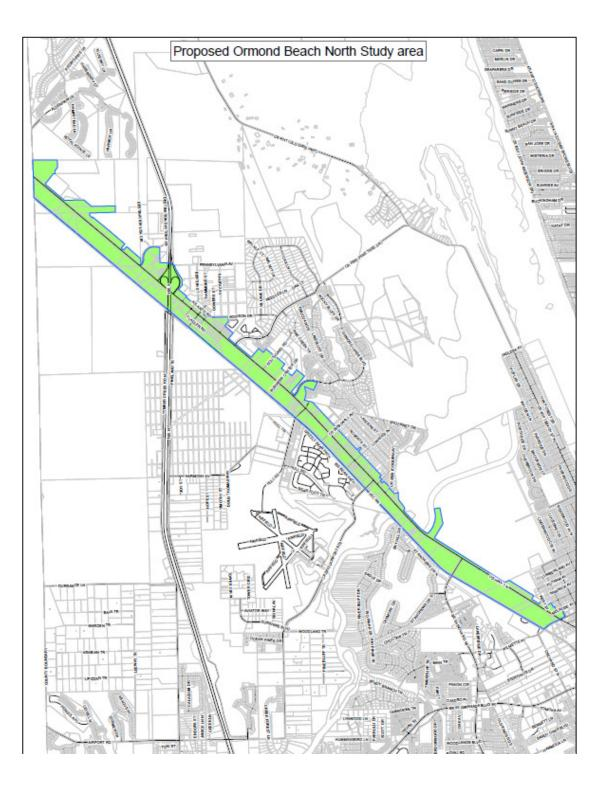
<u>Proposed</u>

Orange City CRA



<u>Proposed</u>

Ormond Beach - North CRA



Proposed

Ormond Beach - South CRA



<u>Proposed</u>

New Smyrna Beach CRA

